PROMOTING CATCHMENT MANAGEMENT ACTIVITIES IN THE MIDDLE SHIRE USING TRAINING AND EXTENSION METHODS


PRESENTED AT THE SATOYAMA
REGIONAL WORKSHOP IN GHANA
10-12 AUGUST 2015
BY
CECILIA MPHATSO CHAULUKA

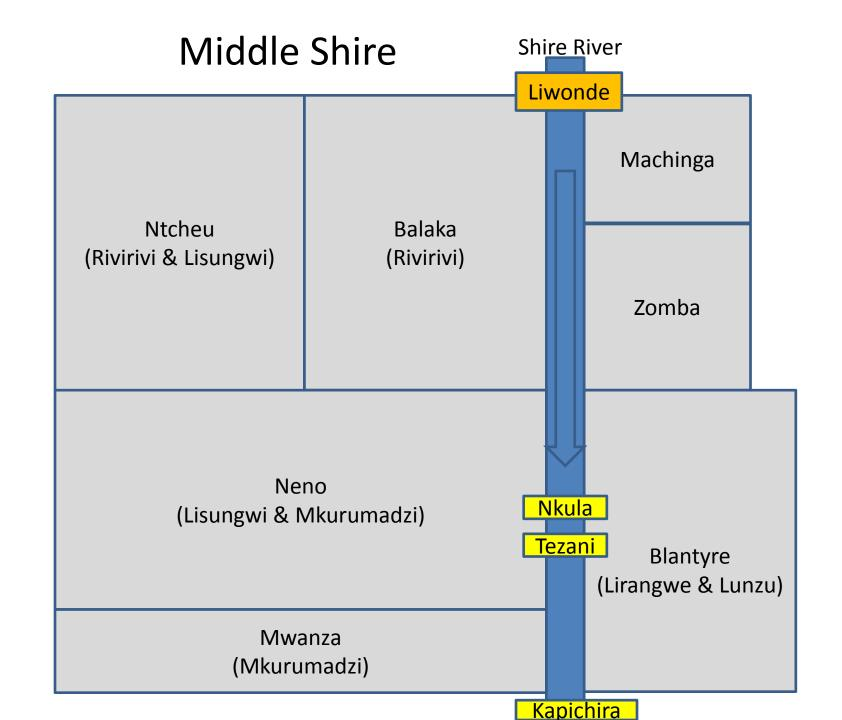
Background of the Project

 Project for Community Vitalisation and Afforestation in Middle Shire (COVAMS)

 (From 2007 to 2012)

For Better Life Better Environment











Training Approach

- Tree Growing (Seedling Production, Direct Sowing, Natural Regeneration, Soil Conservation (Ridge Alignment, Box Ridges, Contour Marker Ridges, Swales)
- Gully Control (Small Scale Check Dams; Sand Bags, Bamboos, Rocks and Logs)
- INCOME GENERATION and SMALL BUSINESS: Bee Keeping, Honey Processing, Vegetable Growing, etc.



Summary of 2011/2012 season						
Number of villages	244					
Households	33,583					
Extension staff	20					
Lead farmers	1,305					
Outputs			Impact			
Training subject	Frequency	Total attendance	Practice H/H	Achie	vement	
Contour ridge planting	1,545		9,367			
Contour ridge planting Small scale gully control				2,376		
	1,545	24,046 12,562	9,367 9,669	2,376	ha checks	
Small scale gully control	1,545 769	24,046 12,562	9,367	2,376 17,298 461,655	ha checks	
	Number of villages Households Extension staff Lead farmers	Number of villages 244 Households 33,583 Extension staff 20 Lead farmers 1,305 Outputs	Number of villages 244 Households 33,583 Extension staff 20 Lead farmers 1,305 Outputs	Number of villages 244 Households 33,583 Extension staff 20 Lead farmers 1,305 Outputs	Number of villages 244 Households 33,583 Extension staff 20 Lead farmers 1,305 Impact	Number of villages 244 Households 33,583 Extension staff 20 Lead farmers 1,305 Impact

Success of COVAMS

- Honey Sales & Eating
 - ← Tree Growing and Income Generation
- Increase in Yields
 - ←Soil Conservation
- Provision of Crossing Point
 - ← Gully Control



Challenges in Extension

Promote catchment conservation

Larger area/Many people

Short time


Reasonable

cost

To cover all catchment area of Middle Shire 735,000 ha

Project for Promoting Catchment Management Activities in Middle Shire (COVAMS II)

(From 2013 to 2018)





Policy



Action

Extension

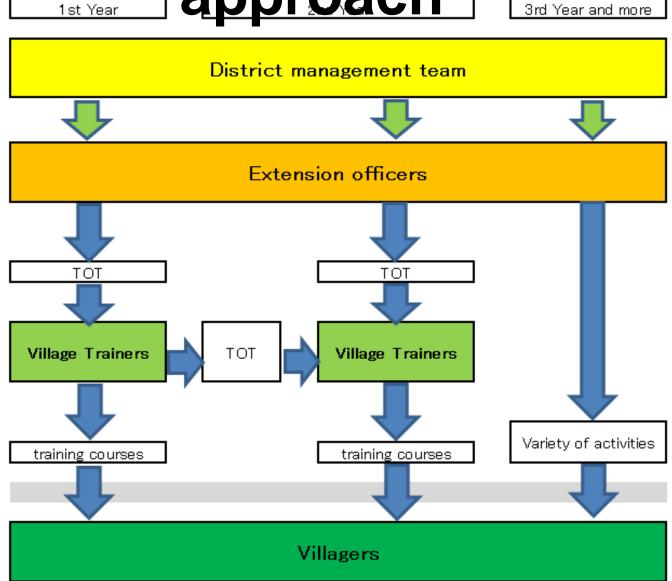
Organisation Structure MAIW, MNREM, MGCDSW JCC **RMT** COVAMS and COVAMS II District 1 District 2 District 3 District 4 COVAMS II management Team COVAMS project District Management Team management team DPD, DADO, DFO, DCDO, EDO Conservation Coordinating Officer Extension officers (000) TOT TOTs Lead farmers Lead farmers training courses Training courses Villagers Villagers



COVAMS

approach

3rd Year and more



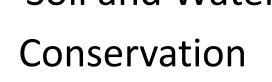
Techniques Involved in the COVAMS Approach

Tree Growing



Techniques Involved in the COVAMS Approach

Soil and Water





Techniques Involved in the COVAMS Approach

Gully Control



Principles of Training within the Approach

- Utilise Local Instructors and resources
- Take place within a village
- Open to everyone
- Repeated to encourage many residents to participate

Achievement up to December, 2014

	Blantyre	Balaka	Mwanza	Neno	Total
Village targeted	37	60	37	38	172
Number of LFs & SLFs	600	300	310	490	1,700
HH targeted	8,807	4,466	4,586	7,199	25,058

Total Cost: MK21.9Million, MK12.9/ LF, → MK873/HH Targeted

Challenges recognised

- Transfer of logistics management for operation
- Securing the operational cost
- Recognition by stakeholders

